

### COASTAL COMMISSION & SEA LEVEL RISE

Public Resources Code

**Division 20** 

California Coastal Act (1976)



Coastal Development Permits

Planning Documents (LCPs, PMPs, LRDPs etc.)

Partnerships, Coordination, Outreach The Coastal
Act provides a
framework for
addressing
SLR impacts to
coastal
resources and
ensuring
safety of
development













# SPECIFIC COASTAL COMMISSION EFFORTS ON SEA LEVEL RISE





#### Coming soon....

Program
Adaptation
Guidance for
critical
infrastructure

#### Guidance documents

- 2018 Sea Level Rise Policy Guidance – provides planning process and adaptation options
- Draft Residential Guidance provides policy language that carries out certain adaptation options
- Guidance on critical infrastructure coming soon (roads, rail, storm water, wastewater)

### Grant Program

- Over \$7M to 40 jurisdictions
- Targets LCP work and funds local governments
- Each is encouraged to engage in appropriate regional coordination





## PORTS AND THE COASTAL ACT

- The Ports of LA, Long Beach, Hueneme, and San Diego are subject to Chapter 8 of the Coastal Act and are required to maintain Port Master Plans (PMPs)
- Chapter 8 addresses:
  - PMP contents
  - Allowable diking, filling, dredging
  - Fill seaward of MHTL
  - Tanker terminals
  - Location and design of development
  - Development types also subject to Chapter 3 of the Coastal Act









## How CCC is Working with Ports on Sea Level Rise







- Coordinating on relevant vulnerability assessments (including through AB 691) and PMP updates
- Engaging in regional coordination
- Encouraging best practices:
  - Early staff to staff coordination
  - No one-size-fits all solutions
  - Cross-jurisdictional coordination